

## 2014 Draft Southeast Alaska Transportation Plan

# **Tonight's Agenda**

Open House 5:30-6:30 pm

Informal review of document, concepts and conversation with ADOT&PF staff

Public Meeting 6:30-7:15 pm

Introductions, ADOT&PF Presentation on Draft SATP

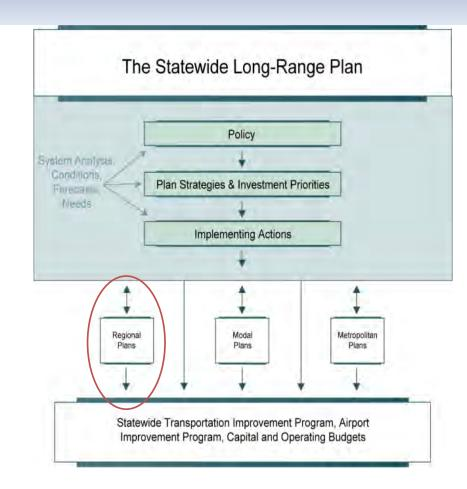
7:15-8:30 pm

**Questions & Discussion** 



#### What is SATP?

- Component of the Alaska Long Range Transportation Plan
- 2. SATP directs investment in regional system over a 20 year period
- 3. Statewide Transportation Improvement Program (STIP) is near-term program of projects





## Why Update the Plan?

- Meet federal requirements
- Fulfill the requirement for AMHS long range plan
- Identify current priorities and guide the development of transportation projects

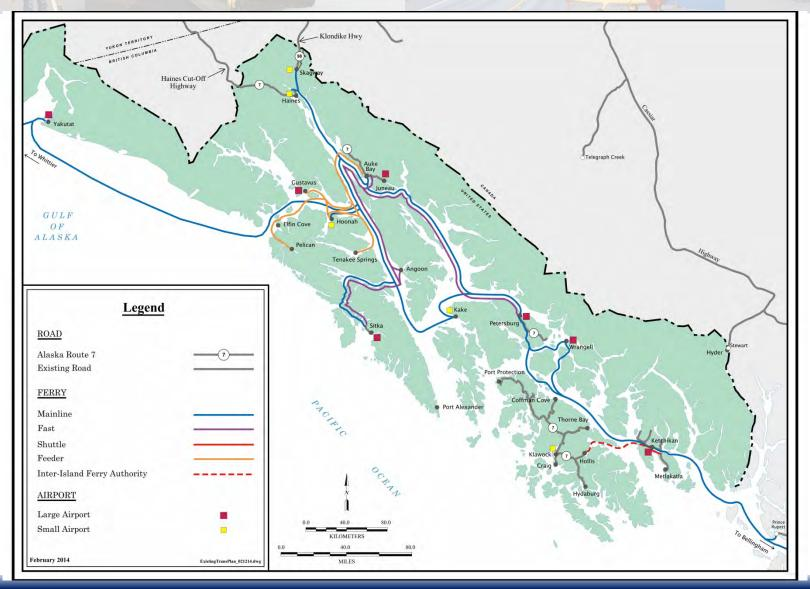


#### Where are we in the Process?

- Completed: Mission and Goals, Scoping
- Current: Draft Plan
- Next: Final Plan

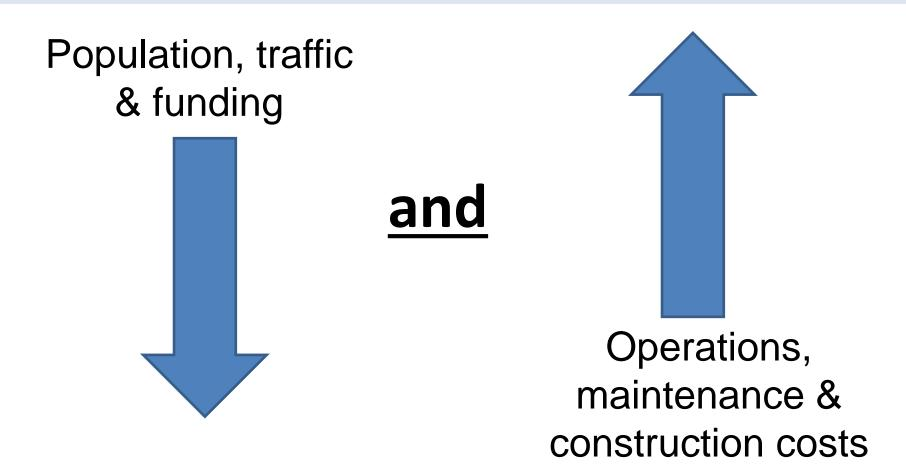
Note --there are current EIS processes for several projects which have separate comment periods and official records

# What is the Existing System?



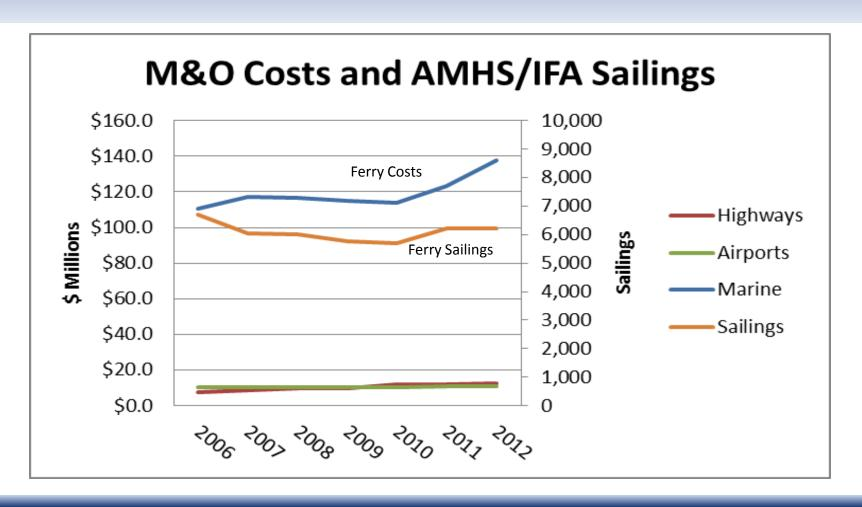


#### What are the Trends?



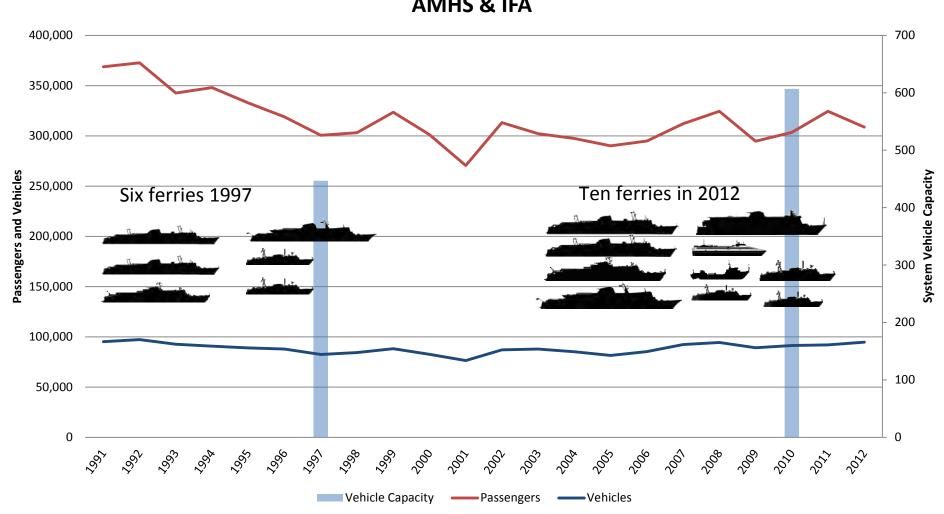


#### What are the Trends?



#### What are the Trends?

## Southeast Region Traffic AMHS & IFA





#### What Does the Plan Consider?

- 3 aging mainliners
- Scoping comments
- Continuing existing routes
- Cost to maintain existing transportation system
- Regional transportation needs
- Current priorities and projects
- Funding Forecasts



# SATP considered 4 options (\$M)

	Capital (20 yr total)	2033 Annual O&M	2033 Annual Refurb	2033 Est Total Annual	Change Annual \$
Baseline System	\$667	\$147.6	\$55.6	\$203.2	-1%
SATP Draft Plan	\$1,066	\$144.8	\$55.3	\$200.1	-3%
Maximize Use of Existing Roads	\$590	\$127.3	\$48.3	\$175.6	-15%
Highway Route 7	\$1,300	\$127.7	\$46.0	\$173.7	-16%



#### What are the Recommendations?

- Better match capacity to demand
- Keep Bellingham service
- Keep cross Gulf service
- Emphasize labor & fuel efficiency



#### What are the Recommendations?

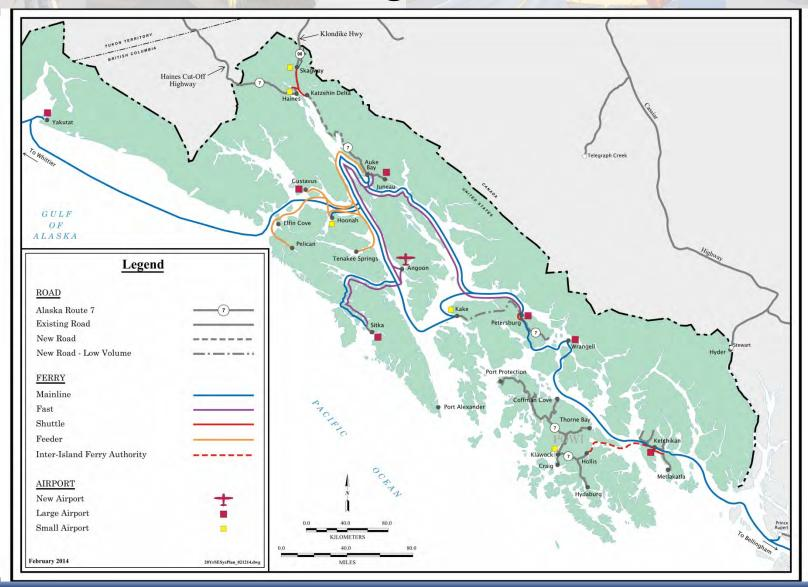
- 2016 & 2017 Alaska Class ferries Lynn Canal
- 2018 Angoon Airport
- 2020 Lynn Canal Highway to Katzehin and ferry terminal
- 2020 Haines-Skagway shuttle ferry
- 2020 Kake–Petersburg Road (gravel single lane) and Wrangell Narrows shuttle ferry and terminals



#### What are the Recommendations?

- 2025 new mainline ferry, potential for a second to follow
- 2028 fast ferry replacement
- 2033 Sitka Warm Spring Bay (planning, environmental, design)

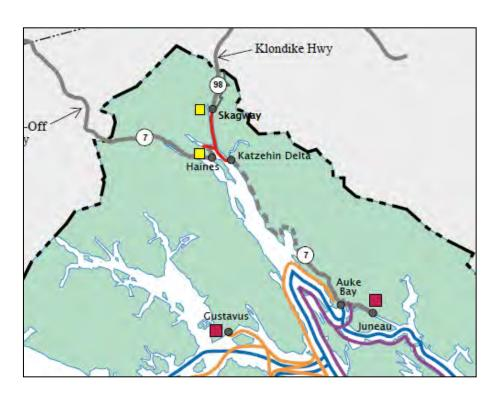
# What will the system look like?





# What is the Impact in Juneau, Haines & Skagway?

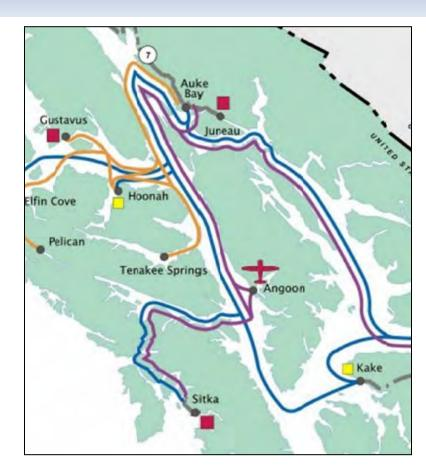
- 1. 2017: Complete 2 Alaska Class ferries, & replace 1 mainliner
  - 1 ACF Juneau-Haines
  - 1 ACF Haines-Skagway
- 2. 2020: Complete road and ferry terminal
  - 1 ACF Skagway-Katzehin
  - 1 ACF Haines-Katzehin
  - Haines-Skagway shuttle





#### What is the Impact in Angoon?

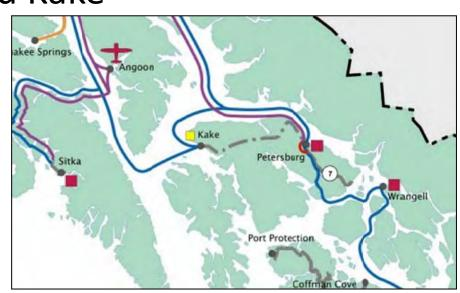
- 1. New airport with IFR approach
- 2. Safer & more reliable air service to surrounding communities
- 3. Continue ferry service to Juneau and Sitka





#### What is the Impact in Petersburg and Kake?

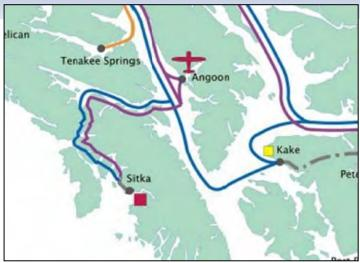
- 1. Build one lane gravel road w/shuttle ferry between Petersburg and Kake
- 2. Continue fast ferry service
- 3. Continue mainline service

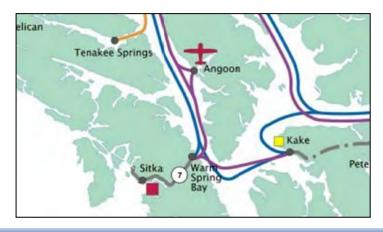




#### What is the Impact in Sitka?

- 1. Continue fast ferry service
- 2. More frequent mainline ferry service north & south
- Develop plans for more efficient lower cost ferry connection (Sitka – Warm Spring Bay)

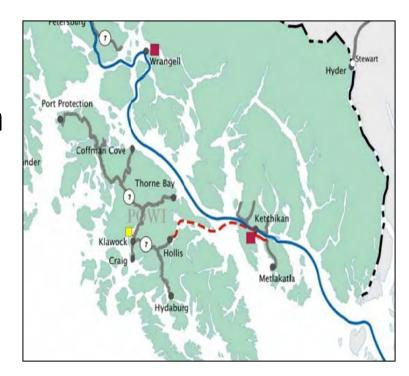






#### What is the Impact in Ketchikan?

- 1. Continue mainline service
- 2. More ferry service to Sitka





# What are the Capital Costs?

	<u>Air</u>	<u>Ferry</u>	<u>Highway</u>	<u>Total</u>
Major projects (\$M)	\$52	\$562	\$609	\$1,223
System refurbishment (\$M)	\$210	\$718	\$414	\$1,342
Total (\$M)	\$262	\$1,280	\$1,023	\$2,565



## How do Annual Expenses Change?

	<u>Air</u>	<u>Ferry</u>	<b>Highway</b>	<u>Total</u>
Operations & Maintenance	0.5%	-7%	34%	-4%
Refurbishment Liability	3.8%	-7%	18%	1%
Total Annual Expense	2.1%	<b>-7</b> %	24%	-3%

Compared to current costs



#### What else is in the Plan?

- Continuing Efforts
- Overview of Existing System
- Appendices
  - A. Essential Transportation and Utility Corridors
  - B. Alternative Scoping Process and Public Response Summary
  - c. Alternatives Comparison
  - D. Public and Government Involvement Plans



## **How Can I Participate?**

- Draft SATP posted at <u>www.dot.alaska.gov/satp</u>
- Comment period open through <u>SEPTEMBER 30</u>

Email: dot.satp@alaska.gov

Mail: ADOT&PF – Southeast Region Planning

P.O. Box 112506

Juneau, AK 99811-2506

Fax: 907-465-2016



#### **Questions & Discussion**

How well does the SATP address Southeast Alaska's 20-year regional travel needs?