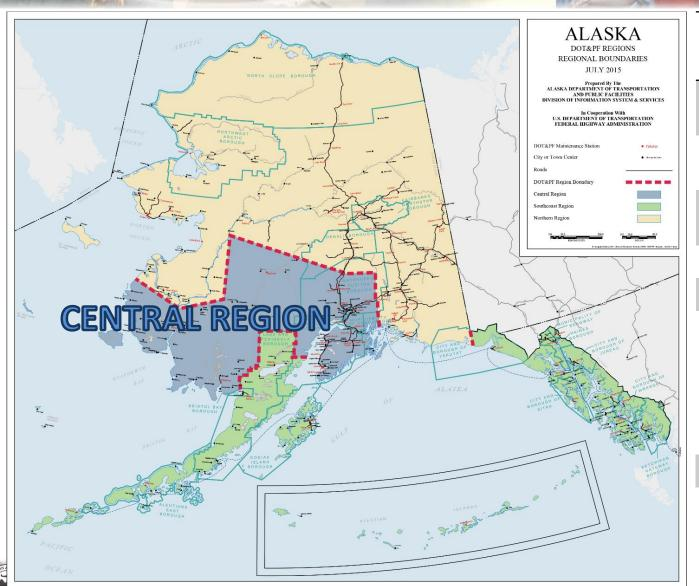


Central Region



CENTRAL REGION STATS

Road Lane	5043
Miles	

20

Maintenance Stations

Maintained	70
Airports	

Bridges	250
---------	-----

Communities

Boroughs:

Anchorage, Matanuska Susitna, Kenai Peninsula, Bethel, Dillingham

Tribes

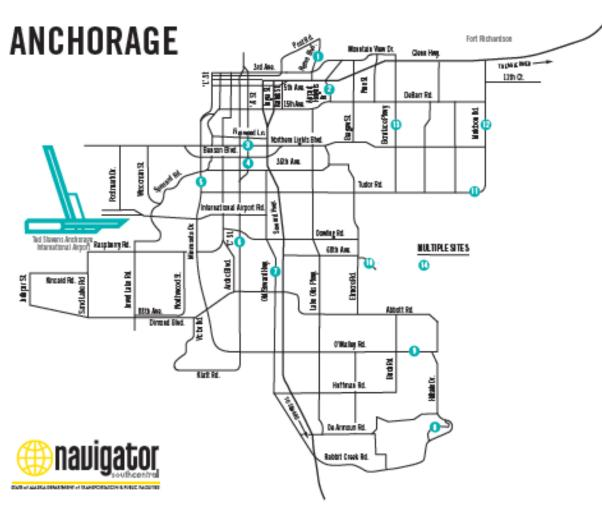
Metropolita AMATSn PlanningOrganization

Central Region Capital Budget

2020 Construction Values	\$196,527,173
2021 Projected Contract Values	\$460m
2021 Active Construction Projects	40
2020 Maintenance & Operations Contracts (PM)	\$7,042,153
2021 Maintenance & Operations Projected Contract Values (PM)	\$7,924,286
State Highway Match	9.03%
State Airport Match	6.25%
2021 STIP	\$340m
2021 AIP	\$120m
2021 State Deferred Maintenance	\$0
2021 AIP Preventative Maintenance	\$6.8m
2021 FHWA Preventative Maintenance	\$13m



2021 Construction - Anchorage



- AMATS: REEVE BOULEVARD, 5TM AVENUE to POST ROAD PAVEMENT PRESERVATION
- 2 AMATS: AIRPORT HEIGHTS, DEBARR ROAD to GLENN HIGHWAY PAVEMENT PRESERVATION
- HSIP: A STREET, MIDTOWN COUPLET OVERHEAD SIGNAL INDICATION U/G
- A STREET, NORTHERN LIGHTS to 40™ AVENUE PAVEMENT PRESERVATION
- MINNESOTA DRIVE, TUDOR to 15™ AVE PAVEMENT PRESERVATION
- 6 HSIP: C STREET, TUDOR ROAD and DIMOND BOULEVARD INTERSECTIONS
- OLD SEWARD HIGHWAY, DIMOND BOULEVARD to DOWLING ROAD PAVEMENT PRESERVATION
- OLD RABBIT CREEK ROAD 00029 NOV 2018 EARTHQUAKE
- AMATS: O'MALLEY ROAD RECONSTRUCTION, LIVINGSTON STREET to HILLSIDE DRIVE
- OTF ALTERNATE ENTRANCE ALIGNMENT (WFL)
- AMATS: CHUGACH FOOTHILLS CONNECTOR, PHASE II
- MULDOON ROAD, DEBARR ROAD to E. 36TH AVENUE
 PAVEMENT PRESERVATION
- BONIFACE PARKWAY, TUDOR ROAD TO JBER GATE,
 PAVEMENT PRESERVATION
- HSIP: ANCHORAGE PEDESTRIAN LIGHTING

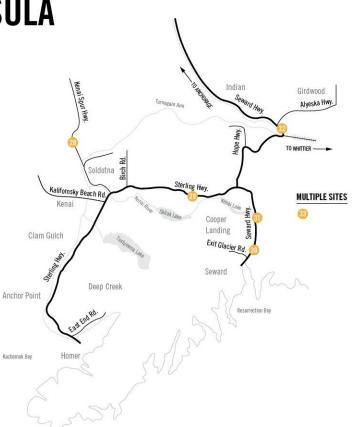


WAGEN/

2021 Construction - Kenai Peninsula

KENAI PENINSULA

#ACON!



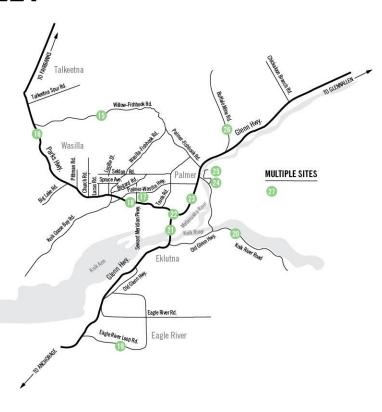
- KENAI SPUR REHABILITATION PHASE II ADVANCE UTILITY RELOCATION
- STERLING HIGHWAY MP 45 to 60, SUNRISE to SKILAK LAKE ROAD RECONSTRUCTION STAGE 1A
- SEWARD HIGHWAY, MP 0 to 8 PAVEMENT PRESERVATION
- SEWARD HIGHWAY, MP 17 to 22.5 REHABILITATION
- SEWARD HIGHWAY, MP 75 to 90 INGRAM CREEK to GIRDWOOD ROAD and BRIDGE REHABILITATION, PH II
- KENAI AREA REPAIRS NOV 2018 EARTHQUAKE





2021 Construction - Mat-Su Valley

MAT-SU VALLEY



- WILLOW-FISHHOOK ROAD 00027 NOV 2018 EARTHQUAKE
- PARKS HIGHWAY BRIDGE REPLACEMENTS: MONTANA CREEK, SHEEP CREEK, and GOOSE CREEK
- SEWARD MERIDIAN PARKWAY ROAD IMPROVEMENTS, PH II PALMER-WASILLA HIGHWAY to SELDON ROAD
- PARKS HIGHWAY, SEWARD MERIDIAN PARKWAY to LUCUS ROAD PREVENTIVE MAINTENANCE
- 19 EAGLE RIVER LOOP PEDESTRIAN UNDERCROSSING NOV 2018 EARTHQUAKE
- (20) KNIK RIVER ROAD, PALMER 00030 NOV 2018 EARTHQUAKE
- (21) HSIP: GLENN HIGHWAY MEDIAN BARRIER, MP 30 to 34
- GLENN/PARKS INTERCHANGE REPAIRS NOV 2018 EARTHQUAKE
- GLENN HIGHWAY MP 40 TO 68 NOV 2018 EARTHQUAKE
- CLARK-WOLVERINE ROAD 00031 NOV 2018 EARTHQUAKE
- CLARK-WOLVERINE ROAD and HUNTLEY ROAD 00046

 NOV 2018 EARTHQUAKE
- BUFFALO MINE ROAD 00118 NOV 2018 EARTHQUAKE PAVEMENT PRESERVATION
- 27) MAT-SU AREA REPAIRS NOV 2018 EARTHQUAKE



Seward Highway MP 75-90

- Seward Highway MP 75-90 (Ingram Creek--Girdwood)
 Reconstruction Ph. 2
- Widening the highway, adding turning and passing lanes, improving geometry and replacing bridges
- Estimated \$80-90 million



Sterling Highway MP 45-60



Knik Goose Bay Reconstruction

- Phase 1: Fairview Loop to Palmer Wasilla
- Design is 95% complete
- Advertising fall 2021 with construction spring 2022
- Estimate: over \$100 million

